






## Colophon

Published by the Dwingelderveld Steering Committee, May 2015. Photos: Hans Dekker (unless stated otherwise).

Text and graphic design: Grontmij. No rights can be derived from the contents of this product.

The Dwingelderveld Development is a joint project of the Province of Drenthe, Reest and Wieden water authority, Staatsbosbeheer, Natuurmonumenten, the municipalities of Westerveld, De Wolden and Midden-Drenthe, the department of Public Works and Water Management, and LTO. The project was made possible by a grant from the Life Fund of the European Union.

on the stepping stones! accessible. Or you can test your balance is the family path, which is wheelchair well as equestrian trails. A special feature is accessible by foot and bicycle paths as of this sweeping wet heathland. The area You: You too can discover the attractions



comeback in recent years. stonechat. Common cranes have also made are the great grey shrike, the skylark and the breed in the area. Typical heathland birds 300 bird species, and over 100 species Birds: Dwingelderveld is the habitat of about

Dwingelderveld is also an ideal habitat for the newt are often hidden in the pools and fens. like the moor frog and the northern crested Dutch reptiles and amphibians. Rare species Dwingelderveld are favourable for almost all Reptiles and amphibians: Conditions in



Dwingelderveld, including the rare silver-studded blue. pine-black colour. There are also dozens of butterfly species in peetle yet? It is almost impossible to miss due to its size and shiny as the tiger beetle and the dung beetle. Have you spotted a dung Insects: Dwingelderveld has many different insect species, such

gentian. Arnica montana and juniper also grow here. in Drenthe. Rare plants include the bog asphodel and marsh heather and common heather, two typical heathland plants Plants: Dwingelderveld is a natural habitat for cross-leaved

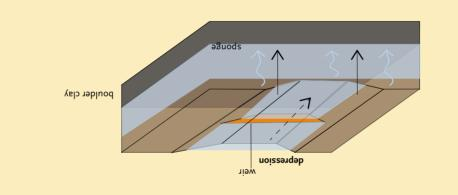


attractive for plants, animals and people. called Natura 2000. Work done in recent years has made the area much more animals. It is therefore part of a network of important European nature reserves, Dwingelderveld National Park is an ideal habitat for many rare plants and

For whom?

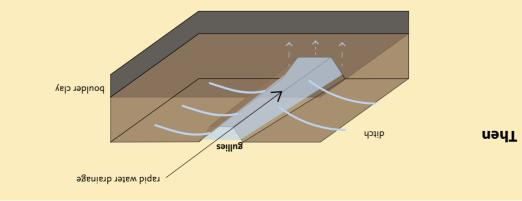
## Discover the area!

Dwingelderveld National Park is the largest wet heathland in Western Europe. A lot was done from 2011 to 2015 to improve the natural values in Dwingelderveld. This has made Dwingelderveld a better habitat for rare flora and fauna. Work on this vast heathland has now been completed. Dwingelderveld is now WETTER, QUIETER, MORE ATTRACTIVE and the heathland is BIGGER. Discover these 3,700 hectares of nature!



surrounding area.

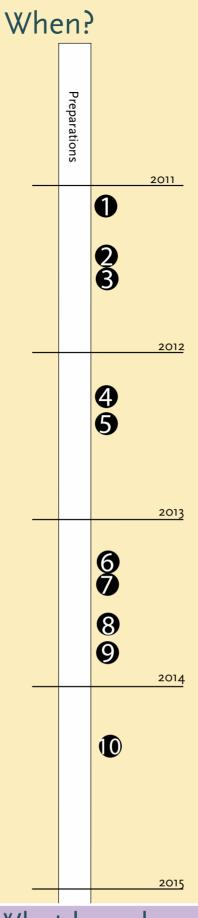
this prevents the area from desiccation. In wet periods there is less flooding in the Dwingelderveld now acts as a sponge, which has two advantages. In dry periods landscape. Layers that had been ploughed over or had disappeared have been restored. The water in Dwingelderveld now drains off slowly through natural layers in the no longer served a function, they were filled in and the area has become WETTER. Now: Agriculture is no longer practised in Dwingelderveld. As the deep waterways

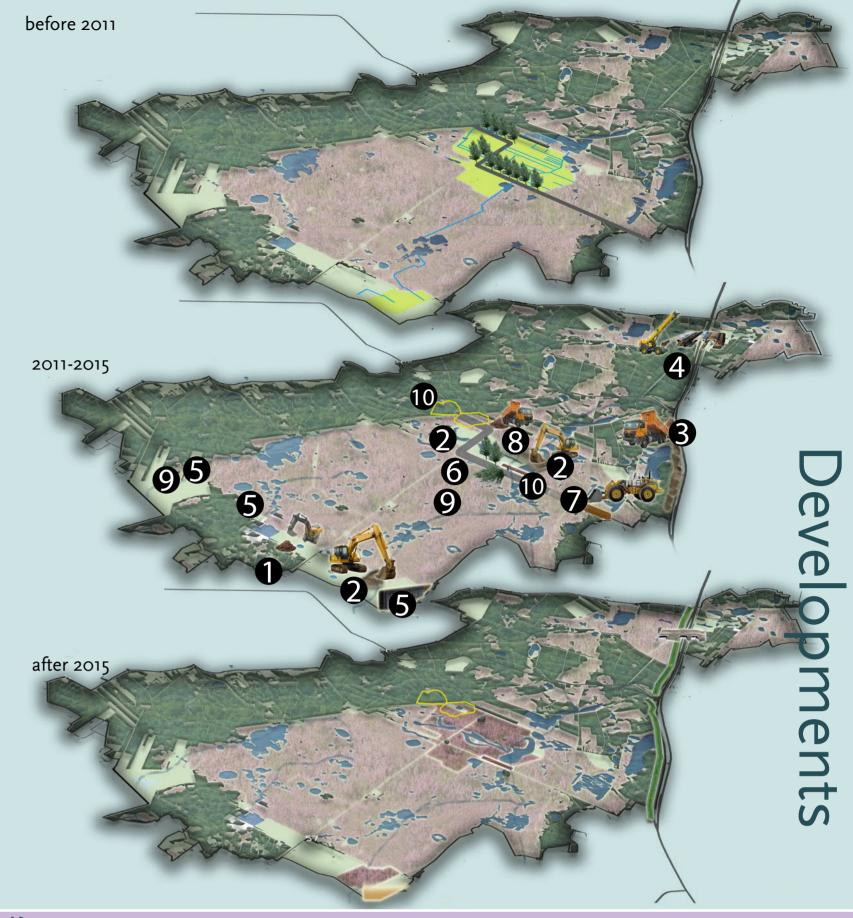


of this land use Dwingelderveld dried up and parts of the heathland were lost. created straight across the heathland so that water could drain off quickly. As a result the requirements was that the land should not be too wet. Ditches and waterways were Then: In the mid-1900s the heathland in this area was cleared for agriculture. One of

Water storage - WETTER

capacity for water storage. were to restore the wet heath habitat and related rare species and to increase the Various measures have been taken in Dwingelderveld in recent years. Important goals From agriculture to nature





What has changed?
The following measures have been taken in recent years to reintroduce wet heathland in Dwingelderveld.



Creation of pools and fens - WETTER

Special pools were created for the northern crested newt. This rare amphibian is only found in a few places in the Netherlands. Two fens by the family path have been restored to their original size and shape. These fens are an ideal habitat for amphibians such as the moor frog.



Excavation of former agricultural areas - BIGGER

Although Noordenveld and Kloosterveld were young agricultural areas, there was a lot of fertiliser in the upper soil layer. Heather cannot grow on this type of soil, so the upper soil layer (35cm average) of large parts of Noordenveld and a part of Kloosterveld were excavated so that heather can grow here again.



Creation of sound barrier - QUIETER

The excavated soil was used to construct a sound barrier along the highway A28. This creates the perception of a 'large, quiet heathland' for both animals and visitors. Experience the effect of this barrier yourself at the new view point, Schapenkop.



Creation of ecoduct - BIGGER

A ecoduct was created to ensure that animals can move easily between the different areas. A number of pools were created and tree stumps placed on the ecoduct so that reptiles and amphibians can also cross. This ecoduct connects Dwingelderveld with Terhorsterzand and beyond. Animals can now safely cross the highway A28 and have a larger habitat and breeding ground.



Our climate is changing and this brings a greater risk of flooding. Water storages contribute to reducing flooding. The water in Dwingelderveld is retained by so-called overflow weirs. Embankments have been constructed to protect the surrounding area against this volume of water (1.25 million cubic metres) so there is less flooding in the



Removal of avenue trees - MORE ATTRACTIVE

A number of trees would slowly die as a result of the wetter conditions, so these have been felled. Removing these avenue trees has also contributed to the openness of the area. Come and experience this open space!



Removal of Kraloërweg - QUIETER

The old asphalt road, which was accessible to motorised traffic, cut right through the heathland. This road has been removed and replaced by a dirt road and a paved bicycle path, so the area has become quieter. Duckboards across the depressions have been built in the bicycle path.



**Creation of depressions - WETTER** 

Weirs have been created in several places to allow the existing nature to slowly adapt to higher water levels and to enable water levels to rise more in the future. The natural north-east to south-west depressions meandering through the area have also been restored. This allows water to be retained in the area for longer, which has a positive influence on nature.



Waterways filled in - WETTER

To increase the wetness of the area, all gullies, canals and waterways have been filled in. This means that water no longer drains off rapidly and remains longer in the area.



Recreational infrastructure - MORE ATTRACTIVE

New bicycle paths and attractive duckboards across the water have been created. This way everyone can enjoy the unique nature of Dwingelderveld. Footpaths, bicycle paths and equestrian trails have been renovated and improved. A new, wheelchair accessible family path has been constructed. In addition, stepping stones have been placed at various locations.